

Cornell Master Plan for the Ithaca Campus

Urban Strategies Inc. • Polshek Partnership Architects • Stantec • New England Engineering







Part II: Landscape Design Guidelines & Precinct Plans

Cornell Master Plan for the Ithaca Campus


Part II: Landscape Design Guidelines & Precinct Plans



Table of Contents

Part 2 | Landscape Design Guidelines & Precinct Plans

1 Introduction



Role and purpose of Part II

1

2

2 LandscapeDesignGuidelines




2.1 The Primary Open Space Network and Key Landscape Initiatives 6 2.2 The Countryside 10 2.3 The Gorges 11 2.4 Greenways 14 2.5 Quads and Greens 2.6 Streets and Walks 31 2.7 Gateways 44

3 Precinct Plans



3.1 The purpose of the Precinct Plans 48 3.2 How the Precinct Plans are organized 48 3.3 How to read the Zone diagrams 3.4 Cross-references to the Part 1 campus master plan 55 3.5 Core Campus Precinct **57** 3.6 West Campus Precinct 135





3.7 North Campus
Precinct
143
3.8 Collegetown
Precinct
153
3.9 South Campus
Precinct
157
3.10 Countryside
Campus Precinct
183
3.11 Northeast Campus
Precinct
201
3.12 Southeast Campus

Precinct

205

Appendix: Development Parameters Matrix




Lis	st of Figures	
01	Primary Open Space	7
	Network Plan	
02	Campus gardens	9
03	Gorges: places of interest	10
04	Campus precincts	49
05	1992 campus precinct	49
	boundaries	
06	Campus zones	50
07	Precinct Overview for	59
	Core Campus	
08	General Guidelines for	61
	Core Campus	
09	Parking, Servicing and Utilities	63
	for Core Campus	
	(below ground infrastructure)	
10	Parking, Servicing and Utilities	65
	for Core Campus	
	(above ground infrastructure)	
11	Strategic Renewal for	67
	Core Campus	
12	Parcel Development and	69
	Key Initiatives for Core	
	Campus	
13	Precinct Overview for	159
	South Campus	
14	Precinct Overview for	185
	Countryside Campus	

	ndscape tiatives		Zo	nes
01	Cascadilla Meadows	13	01	Arts Q
02	Founders' Greenway	15	02	West C
03	Judd Falls Greenway	18	03	Hoy Gr
04	Cornell Park	19	04	Bailey
05	North Campus		05	Garder
	Greenway	20	06	Ag Qua
06	Ag Quad	22	07	Alumn
07	Alumni Quad	24	08	East C
80	East Center Green	26	09	Judd F
09	Vet Quad	28	10	Vet Qu
10	Hoy Green	29	11	Garder
11	East Hill Park	30	12	West C
12	Tower Road	32	13	Cornel
13	Campus Road	36	14	North
14	Rice Drive	39	15	College
15	Mid-Campus Walk	40	16	Maple
16	East Avenue	41	17	East H
17	Garden Avenue	42	18	Cornel
18	Campus gateways	44	19	Arbore
			20	Orchar
			21	McGov
			22	Northe
			23	Southe

Zones				
01	Arts Quad	70		
02	West Center	76		
03	Hoy Green	82		
04	Bailey Plaza	88		
05	Garden Avenue	94		
06	Ag Quad	100		
07	Alumni Quad	106		
08	East Center	112		
09	Judd Falls	120		
10	Vet Quad	126		
11	Gardens	132		
12	West Campus	136		
13	Cornell Heights	144		
14	North Campus	146		
15	Collegetown	154		
16	Maplewood	160		
17	East Hill Village	168		
18	Cornell Park	176		
19	Arboretum	186		
20	Orchards	188		
21	McGowan	194		
22	Northeast	201		
23	Southeast	205		





1 Introduction

Taking a comprehensive and holistic view of the Ithaca campus, Part I of the campus master plan provides general direction for campus development. It describes the broad vision, principles and essential features that should guide all significant physical changes to the campus. It establishes objectives for the physical and functional structure of campus and proposes strategies and initiatives with respect to land use, landscapes, transportation and utilities. Finally, it recommends a set of actions that will be critical to successful implementation of the plan. Users of Part II of the plan should be familiar with Part I and should be prepared to refer to it as they read this document.

Role and purpose of Part II

Part II of the campus master plan builds on Part I, providing more specific direction for the places and precincts that make up the campus. There are two main components to Part II:

Landscape Design Guidelines – This section expands on the Campus Landscape chapter in section 4 of Part I. It repeats the descriptions of the Primary Open Space Network and Key Landscape Initiatives before setting out guidelines for each component of the network and each initiative. The guidelines are general in nature, intended to outline parameters and directions for detailed master plans and designs for each of the initiatives.

Precinct Plans – This section zooms into each of the eight precincts and then into the twenty-three zones within these precincts. It reiterates the vision and objectives for each precinct and zone as a prelude to general and specific guidelines regarding built form, open space, infrastructure, servicing and parking.

An important role of the precinct plans is to help coordinate building development with other initiatives identified in Part I of the campus master plan, many of them University Projects and most of them constituting an Enabling or Concurrent Project. To that end, the precinct plans make frequent reference to projects described in Part I and in the Landscape Design Guidelines. Parcel matrices establish the development capacity for each site and appropriate uses,

and identify Enabling and Concurrent Projects. The precinct plans will be an essential tool for those involved in project planning and design, but they also can be used by anyone seeking more information than is provided in Part I about the vision and objectives for each precinct. For more information on University, Enabling and Concurrent Projects, see section 5 in Part I of the campus master plan.

Part II of the plan uses rendered drawings that conceptually depict the long-term vision of campus, with white buildings in the aerial views representing new development. These are illustrations and are not intended to prescribe how future landscapes and buildings should be designed.

The Vision Plan

1 Arts Quad 2 Ag Quad 3 Kite Hill 4 Hasbrouck Community 5 Cornell Plantations 6 Orchards 7 Palm Road Complex 8 Maplewood Park Community 9 Collegetown 10 Downtown 11 Founders' Greenway 12 Alumni Quad 13 East Center 14 Judd Falls Greenway 15 Game Farm Road Complex 16 Ellis Hollow Athletics Complex* 17 Cornell Park 18 East Hill Village 19 Pine Tree Road Athletics Complex*

> *The athletic complexes shown in South Campus include alternative locations for outdoor facilities.



